







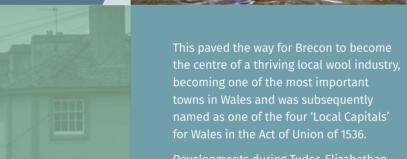
Great food & drink



Adventure time!







On The Water

There are many opportunities to indulge in

vish to turn around and head back to Brecon

naving travelled 2.5 Miles). The canal's wa

a boat, canoes and day boats can be hired

at the basin or take a 2.5 hour organised

cruise in a narrow boat with refreshments

after inspecting the Brynich Aqueduct ther

For the paddler looking for moving water

returning to the basin

Developments during Tudor, Elizabethan and subsequent periods can be seen in House (1582). The Guildhall site (1624), originally a butter market, signified the movement of power away from the castle to the town and is home to the current

in the turbulent years before the Civil War, and King Charles I visited the town cobbled King's Steps in the

The Military have a strong historic presence in Brecon with both the Barracks and home of the South Wales Borderers who fought so valiantly at the famous battle of Rorkes Drift during the 1879 Zulu War. They were granted the freedom of the town in town is also honoured to have strong links with The Gurkha Wing (Mandalay) who have been part of the community in Brecon since bestowed upon them in April of 2017. There is so much more to learn about our historic market town, for more information please



and can be run between October and March or on other occasions as indicated by the Usk to assist the paddler both on the canal

The river can be interesting and challenging

down towards Talybont-on-Usk through the The paddler may consider contacting Brecon Brynich Lock (at this point the paddler may Canoe Club for local advice

and the river. www.breconbeacons.org.uk

will provide good fishing opportunities in the appropriate seasons in a tranquil setting. There are two fishing associations for this on the Brecon & Monmouthshire Canal a further licence is required which can be obtained from Canal & River Trust.



www.canalrivertrust.org.uk

The Promenade

The Promenade offers a fantastic outdoor space in which to walk, play, picnic and enjoy the wonderful fresh air. Sitting adjacent to the River Usk, the longest of the rivers in the National park, it is an important area for wildlife and nature.

Hire a rowing boat or pedalo, play in the park, be entertained in the amusement arcade or just enjoy the views with a coffee or ice cream. Newly refurbished toilet facilities are available and there is plenty of parking.

The bandstand hosts regular entertainment events through the summer (contact Brecon Town Council on 01874 622884 for info).



countryside where lovely sights and sounds can be experienced. www.cantref.com/ride

Family Fun in Brecon

Brecon is a great family town

and has plenty to keep children

of all ages entertained. For younger

children, the Play Barn at Brynich

and Cantref Adventure Farm are a must.

The Leisure Centre is also superb for all ages

whether it be swimming, squash, badminton and

many more activities. You may simply want to choose

from one of the free parks sited around the town or visit

the skate-park to test any daredevil skills! The Coliseum Cinema

and Theatr Brycheiniog are excellent places to unwind after all the

itement. Don't forget to treat yourselves to a fresh locally made

ice cream and be sure to visit the Promenade for more family fun!

Eating out in Brecon

where there are a variety of flavours to suit all tastes.

When walking up our hills and mountains, why not

There are several independent butchers offering

quality and provenance and plenty of home-

take a bottle of locally sourced water.

made cakes to excite the taste buds.

with a dash of Welsh dishes too.

The evening offers some spicy options

Try locally brewed ale, full of flavour and local character.

Brecon currently boasts many pubs, cafes, restaurants and hotels

Morgans - Vintage & Collectabl 8 The Struet, Brecon LD3 7LL

Beacons Crafts

Bethel Square, Brecon LD3 7JP 01874 625706

Bobbins 6 The Bulwark, Brecon LD3 7LB 01874 622287 Bobbins-brec

11 Lion Yard, Brecon LD3 7BA 01874 620086

The Clarence Inn

Ty Helyg Guest House

Young's of Brecon

Beacons Antiques 2 The Bulwark, Brecon LD3 7LB 01874 623883

The Retreat - Yoga

(Robs No Worries Yoga)
Wellbeing Centre, St Mary St,
LD3 7AA Brecon
01874 625358
info@theretreatbrecon.co.uk

The Retreat - Sports Wellbeing Massage (Sharons Body Work of Wellbeing Centre, St Mary St, Brecon, LD3 7AA 01874 625358 info@theretreatbrecon.co.uk

The Retreat - Holistic & Massage Therapies Wellbeing Centre, St Mary St, Brecon, LD3 7AA 01874 625358

The Hours

Centre of Attention 9 Lion Street, Br 01874 623233

Nicholls Lifestyle Store

Nicholls Country Store 6b The Bulwark, Brecon LD3 7LB

fyibrecon.com

Castle of Brecon Hotel www.breconcast 01874 624611

Fire & Stove Shop Ltd.

The Proper Pizza Co. Old Tool Box, Lion Yard, Brecoi 01874 620036

Morgans Butcher
103 The Struet, Brecon LD3 9EE
01874 623522

Beacons Laundry St Mary's Street, Breco 07809 485829

Theatr Brycheiniog Canal Wharf, Brecon LD3 7EW 01874 611622 info@brycheiniog.co.uk

Brecon Pet & Garden

Golf

Brecon Golf Club is situated on the west side of town with fine views of the Brecon Beacons. Established in 1902 and originally designed by James Braid with a yardage of 6122 and a par of 70. It is regarded by many as one of the finest 9 hole courses in Wales. The course can accommodate all levels of ability and it is predominantly flat and easy to walk. After a game enjoy the comforts and a warm welcome at the clubhouse which provide snacks, meals or just a drink. www.brecongolfclub.org.uk

Cradoc Golf Club is situated 2.7 miles north-west of Brecon. The club was founded in 1967 in the beautiful setting of the Brecon Beacons. It is an eighteen hole parkland course 6188 yards long off the back tees par 71 and is the permanent home for the prestigious Coors Welsh Tournament of Champions. It also has a 10 bay floodlit driving range, a chipping green and many other features to suit the enthusiastic golfer it is able to accommodate all levels of ability. It has a fine clubhouse, recently refurbished with excellent facilities. It has a comfortable lounge with a fine bar and a seventy seat restaurant offering

an extensive menu. www.cradoc.co.uk

Another activity to be considered could be cycling. There is a traffic free cycle route, running alongside the Brecon &


mountain bike route. It leads out of Brecon into the hills passing through Llanfrynach, Talybont-on-Usk, experiencing stunning views on the way. Then head back to Brecon for a refreshing drink in one of the many

Cycling

Monmouthshire canal to Brynich Lock on a level surface, perfect

for family rides. A useful guide for safe use of tow paths can be found at www.waterways.org.uk

For those who ride mountain bikes and are more adventuresome consider the 25 mile Gap circular Aber, Abercynafon through the Gap, then downhill pubs or cafes in the town. www.breconbeacons.org



The market town of Brecon is steeped in history dating back as far as the Iron Age. The town has a strong Norman influence with the ruins of the castle, built within 25 years of the Norman conquest and the impressive cathedral which originated as a Norman church in the 11th century and also houses a 12th century Norman font. The name Brecon, is traced by scholars from the 5th century Brychan through latinised

> of England and Lord of Brecknock, it wasn't until 1411 that the Borough of Brecknock received a Royal

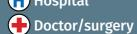


Rivers, cana Brecon and cake wall Poetry Trail Have a half day to Brecon has a lively arts scene and is well known for the walks in and around the surrounding countryside but are you aware of spare- fancy Brecon Town sits at the confluence of three rivers, River the town's own poetry trail? The trail encourages you to explore a walk? Usk, Honddu and Tarell, at the Heart of the Park in the the corners, streets, shops and rivers of the town and gives you a **Brecon Beacons National Park.** An easy 2.5 miles taking different view on the historical town's celebrated landmarks. about 2 hours, starting from Bethel Square. The town nestles in the foothills of the Beacons which Ten Welsh poets were commissioned in 2012 to compose four-Brecon Market Hall The walk will take you beside the River Usk and boasts the majestic Pen-y-Fan, the highest mountain in line verses (5 in English and 5 in Welsh) These poems have canal. You will pass the Guildhall, turn right eneral markets on Tuesday Southern Britain at 886m above sea level. been reproduced on slate plaques and attached to buildings Fenni Fach Rd and Fridays, Farmers Market and head down Ship Street (originally called and Craft Markets on various weekends, as well as other around the town as a permanent artistic installation for the Sheep street) descending onto the floodplain Wander around the ancient cathedral, take in a show enjoyment of the people of Brecon and visitors to the town. of the river Usk. Look out for a plaque showing at the theatre; buy fresh local produce at Brecon the highest recorded flood in 1853. Looking to The trail takes approximately an hour and starts at Theatr Brycheiniog Farmers Market, take a leisurely stroll or cycle the right, the impressive buildings of Christ where award-winning poet and playwright Menna Elfyn cleverly along the canal, enjoy some retail therapy or __ To Bandstand. College founded by Henry VIII can be seen. incorporates references to the myths of the Mabinogion. simply enjoy the variety of historic buildings Gurkha Path Turn left before the Usk Bridge and descend and take a break at one of our fine eateries. the steps on your left, watch out for signs 1 Theatre Brycheiniog, Canal Wharf - Men Elfyn of the old town wall, tower and gateway. The choice is yours! 2 Riverside Walk near Boar's Head - Owen Sheers Turn right along Harp Terrace, follow Scout Lane to 3 Promenade / Watergate - Grahame Davies its end at the wooden gate, go through the gate. Pen y Crug walk 4 Bench in Market Street - Ceri Wyn Jones Walking alongside the River Usk keep your eyes 5 Mount Street Junior School - Catherine Fisher A walk up to the Iron Age! peeled for the wartime pill boxes. Continue 6 Brecon Visitor Information Centre - Chris Meredith to follow the river to the treatment works. Walk through time and enjoy Brecon Bus Station - Paul Henry the spectacular views. Turn left walk up towards the gate then continue 8 Andrew Morton Books, Lion Yard - Clare E Potter along the lane towards the Monmouth and The walk is 3 miles/5.5km long 2 Ardent Gallery, High Street - Tony Curtis Brecon Canal. The lane joins the canal, turn left and should take about 2 hours. 10 The Hours Café & Bookshop, towards Brecon. The canal is over 200 years old. There are six stiles to negotiate. Look out for the lime kilns which provided lime Ship Street - Gillian Clarke Climb the steps beside the tourist information to improve the quality of the soil for agriculture. centre, turn left along Heol Gousnou and at the traffic At bridge 165 cross the canal, lights, turn right up The Struet. Cross Priory Bridge over the turn left along the Watton. Afon Honddu and follow the B5420 road for 700m as it bends around Passing the barracks on your right Brecon Cathedral and continues towards the edge of the built up area. you will come across the Regimental After the last houses on the left, turn left into the road signed as Maes-y-Ffynnon, Museum of the Royal Welsh. then turn immediately right and follow its gentle curves to a turning circle. Don't miss out a visit to the museum, discover the Turn right to follow the public footpath which is signed across bravery of the soldiers and Zulus at Rorkes Drift. the grassed area. Take time to inspect the covered well of Turn right from the museum and pass Ffynnon Maen-du at the edge of the grassed area. Llangaes some of the 24 lime trees - a tribute to The path rises gradually through a succession of fields in a straight line towards the the 24th Regiment - along the Watton. summit of Pen-y-Crug. Look out for the stile in each hedgerow as you climb the hill. Turn right at the Guildhall to get back Eventually you meet a stile giving access onto the open common. Walk towards to the start at Bethel Square. the summit of the hill noticing the series of hollows, some flooded, to both Plenty of cafes await to refresh you with left and right. They can be easier to spot in winter when the bracken has died back and mark the area of the Pen-y-Crug brick and tile works. chocolate or on a sunny day, ice cream. Continue up the slopes of the hill and pass through the obvious gap in the earth ramparts which encircle the summit of the hill. These banks and ditches are believed to have been thrown u by people of the Silures tribe during the Iron Age (750BC-AD43). It is likely that they would have originally have been topped off with a palisade of wooden stakes creating a formidable defence against wouldbe attackers. The ramparts enclose an area of 12.5 acres. Rock and earth excavated from each of the four concentric ditches was thrown down the slope to form a bank. This, the most spectacular of all hill-forts in the area would have been a major centre for the Silures, the tribe whose territory extended across all of south east Wales. Walk to the trig point on the summit of the hill which stands at 331m/1088 ft above sea level. Retrace your steps through the gap in the ramparts and turn sharp left below the outer bank. Head for a waymark post and clumps of gorse some 150m away where you will find a number of small shallow quarries. Descend the slopes of Pen-y-Crug towards a hollow (and TV mast in the distance) out of which a path ascends a bracken covered bank to a gate at the edge of the common. Through the gate, follow the hedged track beyond, down the hill, eventually emerging onto the B4520. Turn right and follow the road back into the centre of Brecon for a well-deserved coffee and cake. Playing Fields

Information





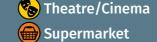








🚇 Canal basin





Brecon War Memorial Hospital 01874 622443 Well Pharmacy Brecon 01874 622789 Boots Pharmacy Brecon 01874 622917

Brecon Town Council Powys County Council 01874 622884